### STREETSCAPE DESIGN ELM STREET + FRONT STREET INTERSECTION

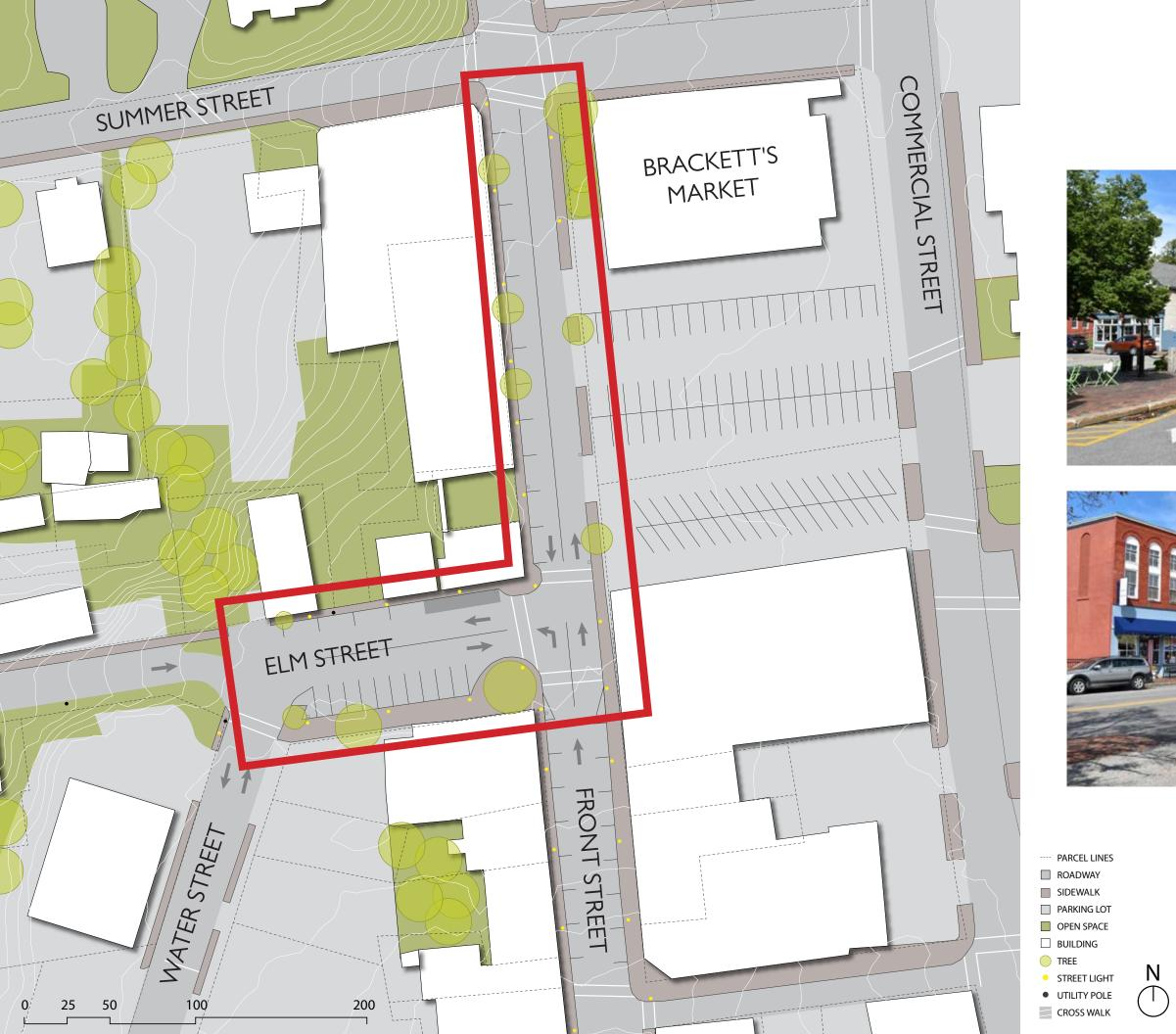
### ANALYSIS AND PRELIMINARY CONCEPTS

Jessica Kimball Steve Thompson

tjd&a Landscape Architects & Planners

September 26, 2019





### THE SITE







# ISSUES

# PERCEIVED END OF DOWNTOWN UNDER UTILIZED PEDESTRIAN SPACE POOR STREET TREE HEALTH



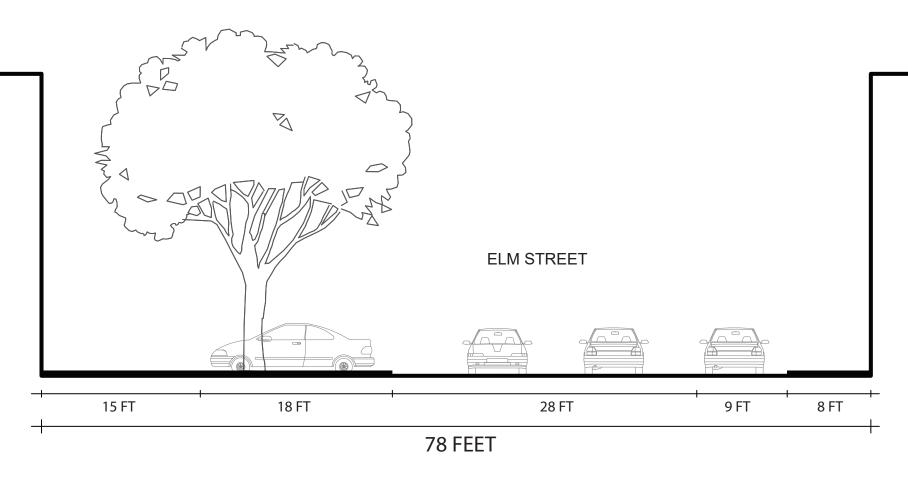


### PERCEIVED END OF DOWNTOWN AT ELM STREET INTERSECTION



## **ELM STREET**







Ν

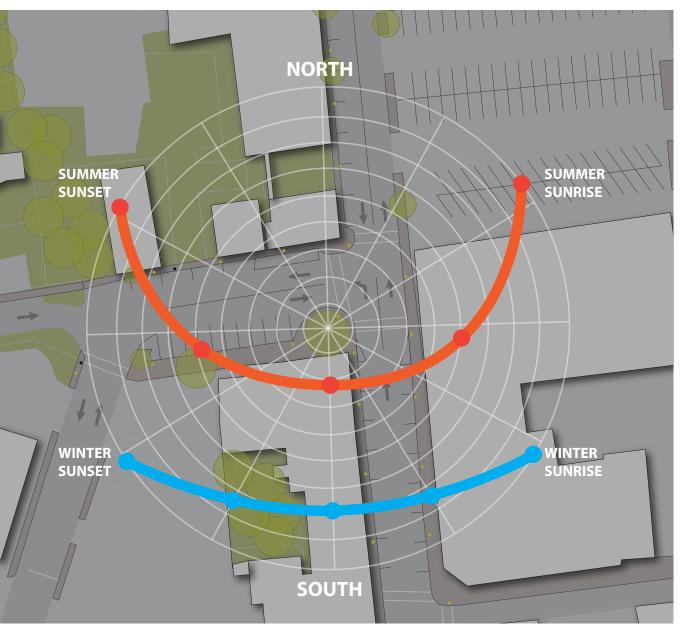
### UNDER UTILIZED PEDESTRIAN SPACE



### HIDDEN PEDESTRIAN SPACE WINDOWLESS ADJACENT FACADE



### UNDER UTILIZED PEDESTRIAN SPACE

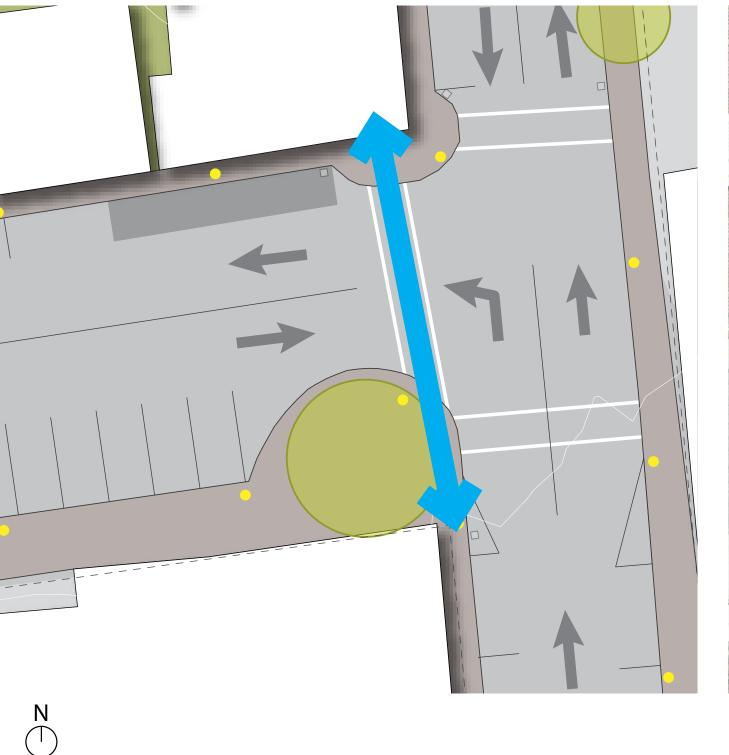




### LACK OF SOLAR GAIN



### **CROSS WALK ORIENTATION**



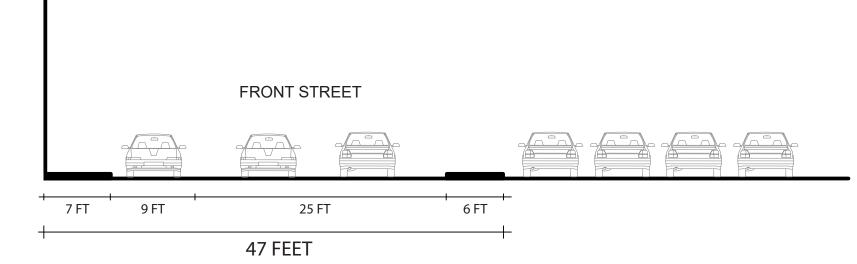


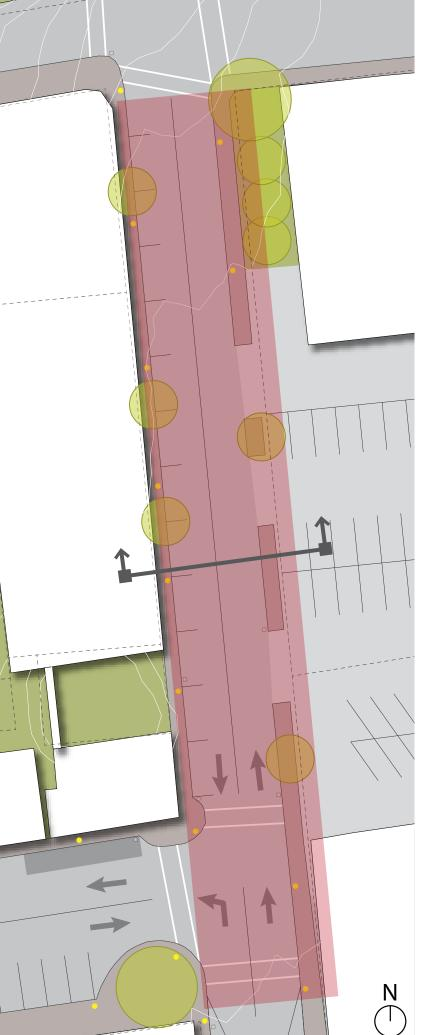




# FRONT STREET





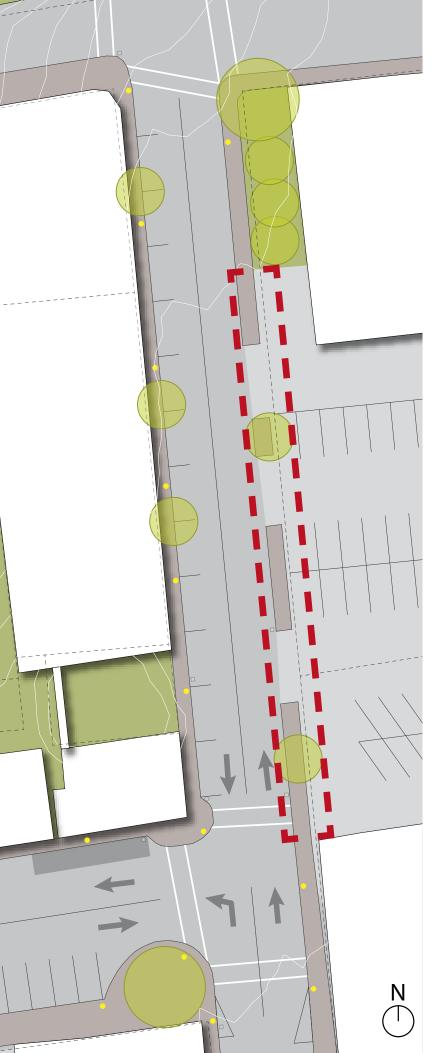




### VOID IN STREETSCAPE: BRACKETT'S MARKET













### NARROW SIDEWALK WIDTH ON FRONT STREET NORTH OF ELM STREET





### POOR STREET TREE HEALTH







### NORWAY MAPLE IN POOR HEALTH





### **VEHICULAR CONDITIONS**

### TOTAL PARKING SPACES: 26

### FRONT STREET PARKING

• Parallel parking on west side (12 spaces)

### **ELM STREET PARKING** • Perpendicular parking on south side (10 spaces) • Parallel parking on north side (4 spaces)

- Loading zone

### FRONT STREET CURB CUTS: 3

### BICYCLE INFRASTRUCTURE: **()**



# DISCUSSION

You know this area better than anyone...

- What have we missed?
- What is important for us to recognize?



# **OPPORTUNITIES**

- Elm Street intersection: there is room for design
- Strengthen the pedestrian streetscape experience
- Increase pedestrian traffic north of Elm Street
- Improve street tree health

# or design xperience Street

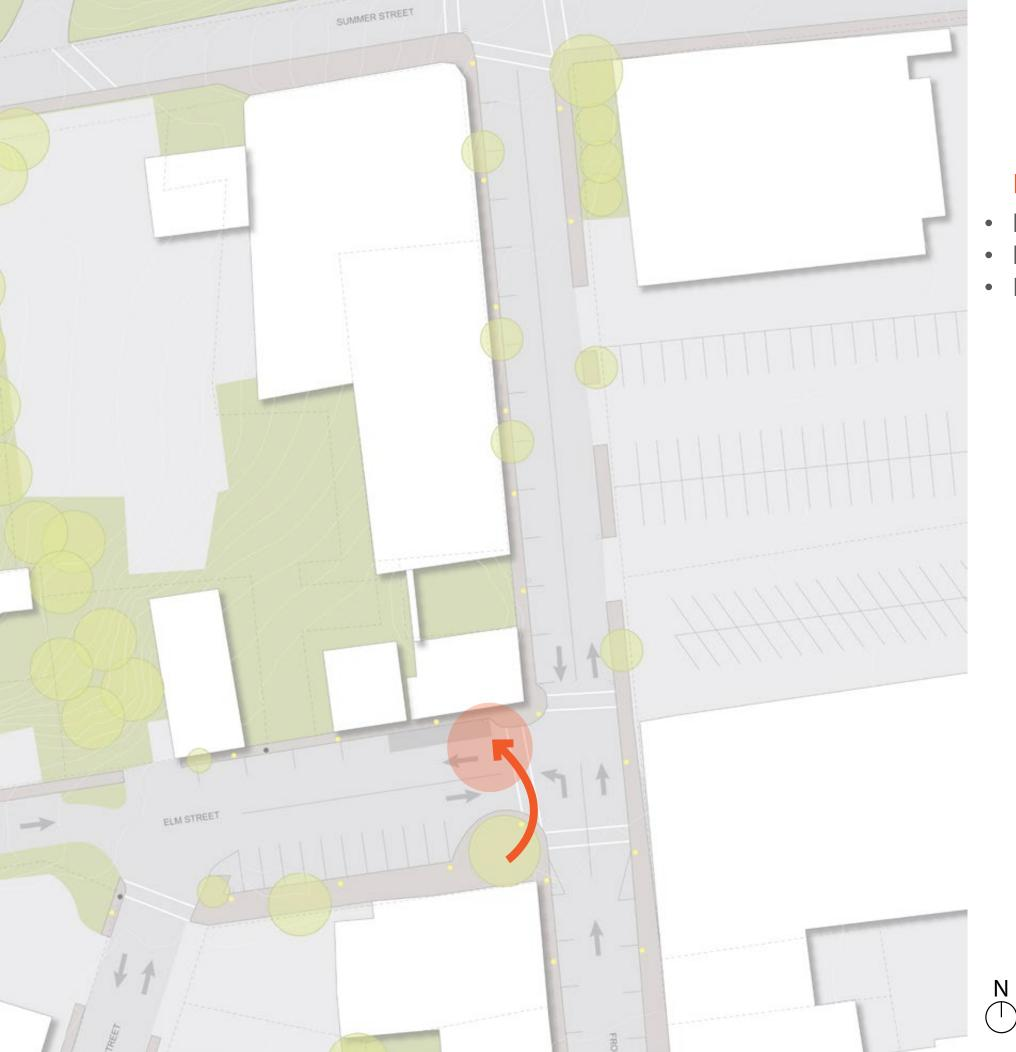


## WHAT MAKES A SUCCESSFUL STREETSCAPE?



- STOREFRONT WINDOWS
- HEALTHY STREET TREE CANOPY
- PARALLEL PARKING
- STREET FURNISHINGS
- SEASONAL PLANTINGS
- SOLAR EXPOSURE
- WIDE SIDEWALK



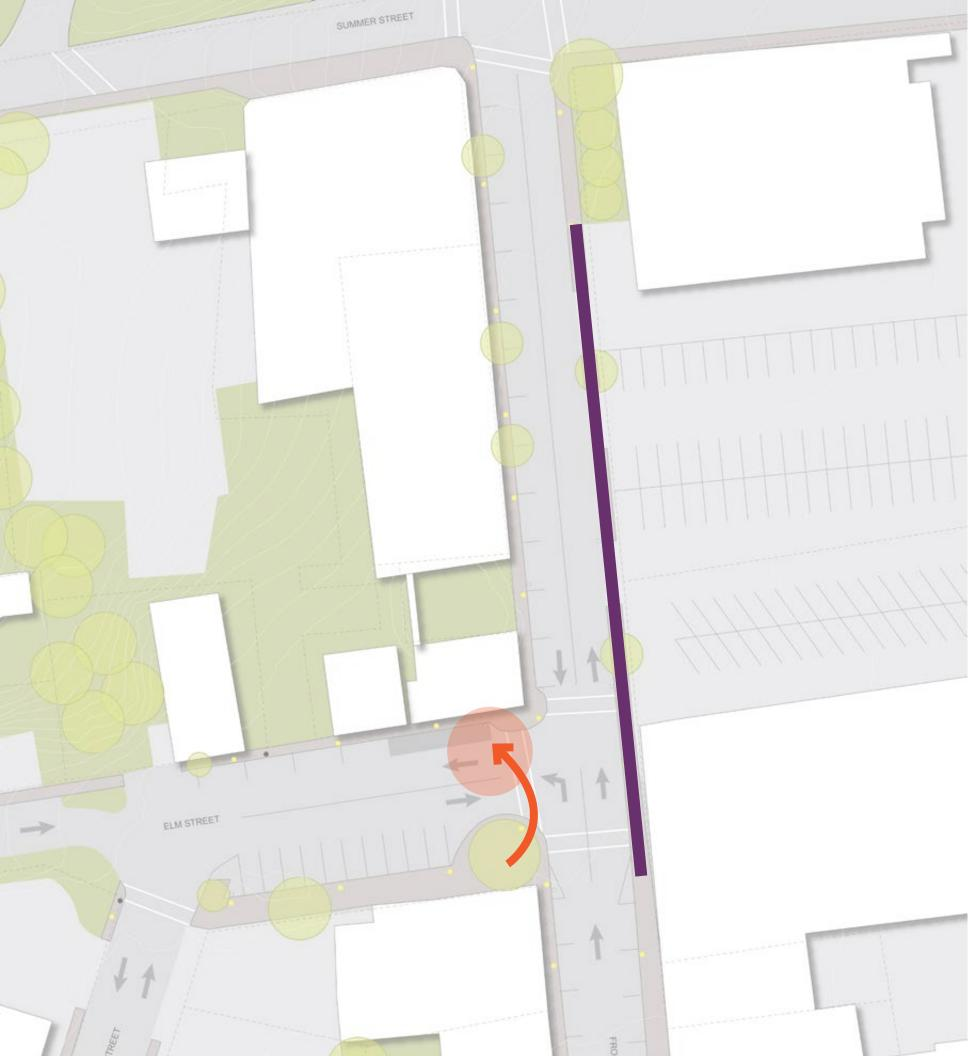


- Improve quality of the space

### OBJECTIVES

• Improve solar gain on north side of intersection • Make space more visible to pedestrians





- Improve quality of the space

### **Close the gap in the streetscape**

- Improve pedestrian experience
- Improve pedestrian safety
- Improve street tree health

N

### **OBJECTIVES**

• Improve solar gain on north side of intersection • Make space more visible to pedestrians





- Improve quality of the space

### **Close the gap in the streetscape**

- Improve pedestrian experience
- Improve pedestrian safety
- Improve street tree health

### Improve sidewalk infrastructure

- Improve street tree health

Ν

### **OBJECTIVES**

Improve solar gain on north side of intersection • Make space more visible to pedestrians

• Create space for sidewalk infrastructure • Invite pedestrians to storefronts north of Elm Street





- Improve quality of the space

### **Close the gap in the streetscape**

- Improve pedestrian experience
- Improve pedestrian safety
- Improve street tree health

### Improve sidewalk infrastructure

- Improve street tree health

### **Connect with existing pocket park**

- Expose pocket park to streetscape

Ν

### **OBJECTIVES**

Improve solar gain on north side of intersection • Make space more visible to pedestrians

• Create space for sidewalk infrastructure • Invite pedestrians to storefronts north of Elm Street

• Tie new pedestrian space to pocket park







- Improve quality of the space

### **Close the gap in the streetscape**

- Improve pedestrian experience
- Improve pedestrian safety
- Improve street tree health

### Improve sidewalk infrastructure

- Improve street tree health

### **Connect with existing pocket park**

- Expose pocket park to streetscape

### **Maintain Parking**

- Elm Street: 14 spaces
- Front Street: 12 spaces

Ν

### **OBJECTIVES**

• Improve solar gain on north side of intersection • Make space more visible to pedestrians

• Create space for sidewalk infrastructure • Invite pedestrians to storefronts north of Elm Street

• Tie new pedestrian space to pocket park



# PRELIMINARY CONCEPTS

- 3 concept designs starting point for discussions
- Variations in parking, sidewalk space, street plantings
- Concepts layout a framework for further design
- Elm Street: Presentation/Discussion
- Front Street: Presentation/Discussion



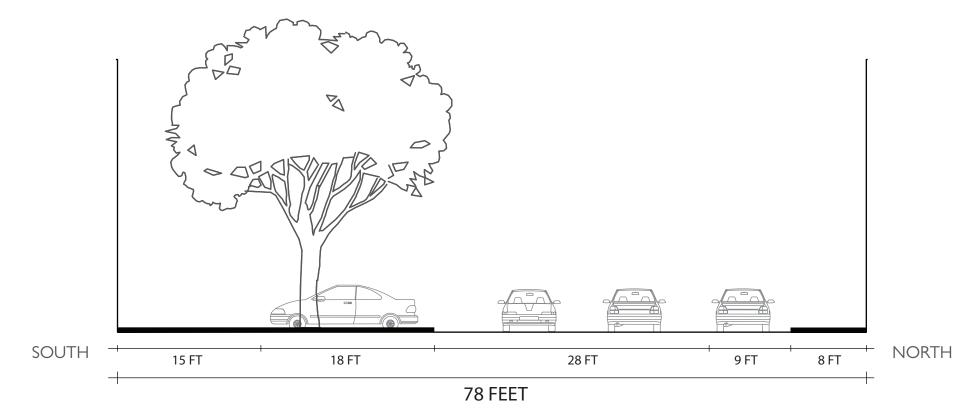


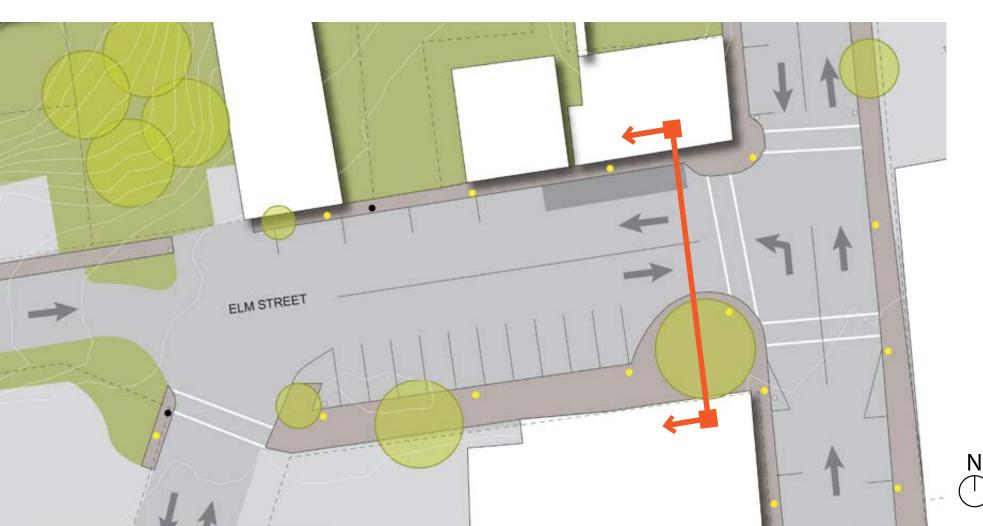
### ELM STREET **3 PRELIMINARY CONCEPTS**











### ELM STREET **EXISTING CONDITIONS**

### **Pedestrian Space** • Focus on south side of intersection • Underused sidewalk space

### Parking

- 4 Parallel (north)
- Loading Zone

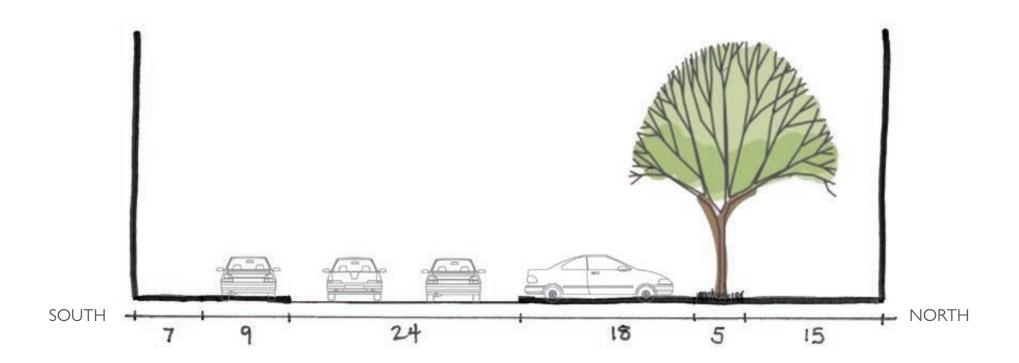
### **Street Trees**

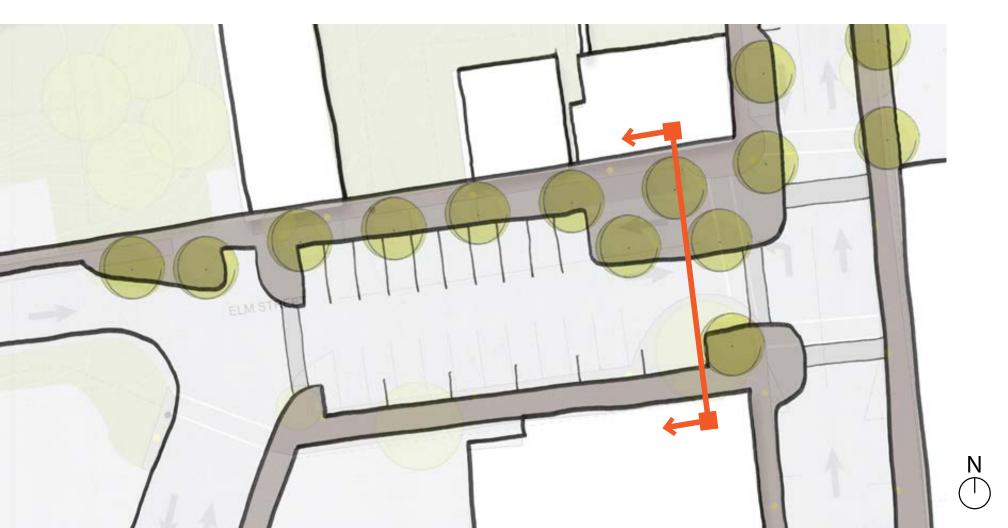
- No trees (north)

### Vehicular Travel Lanes • 28 feet wide

• 10 Perpendicular (south)

• Healthy linden trees (south)





### **Pedestrian Space** • Focus on north side of intersection

### Parking

### **Street Trees**

• 24 feet wide

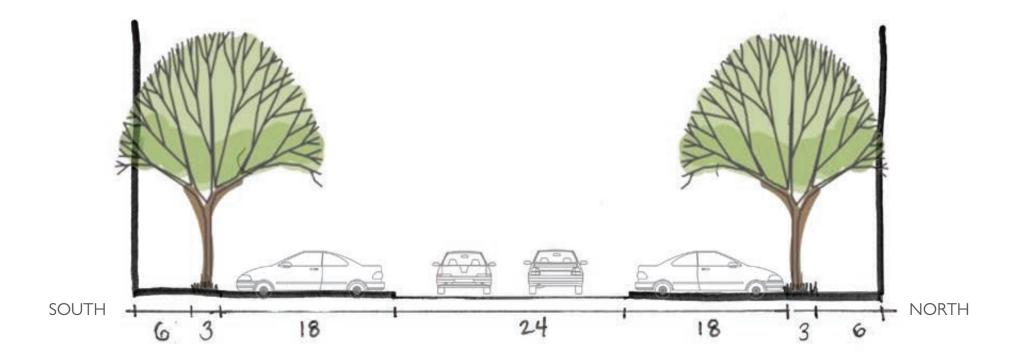
### ELM STREET CONCEPT I

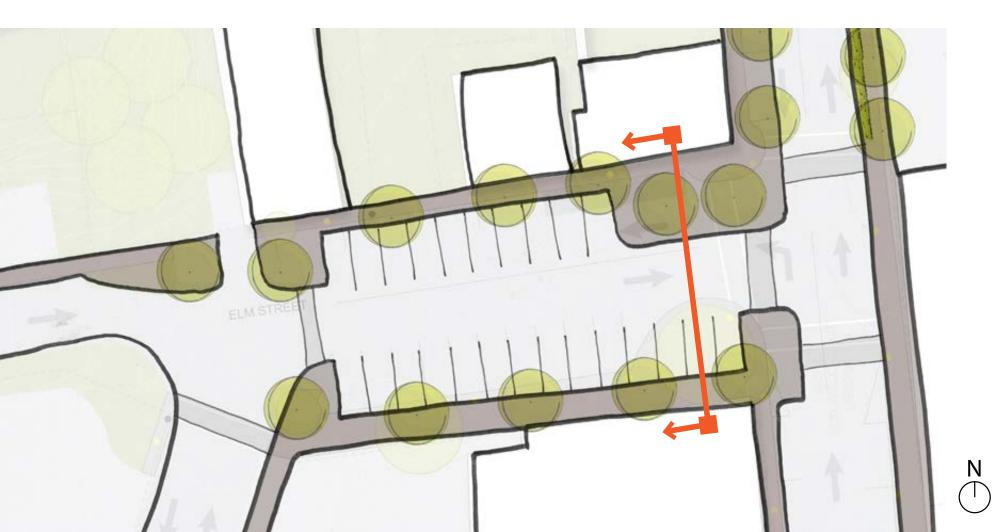
• Opportunity for focal point • 7-foot sidewalk (south) • 15-foot sidewalk (north)

• 6 parallel (south) • 10 perpendicular (north)

• Maintain Linden tree at corner • No new trees (south) • Single Row (north)

# Vehicular Travel Lanes





### Pedestrian Space • Focus on north side of intersection • Opportunity for focal point • 6-foot sidewalk (north & south)

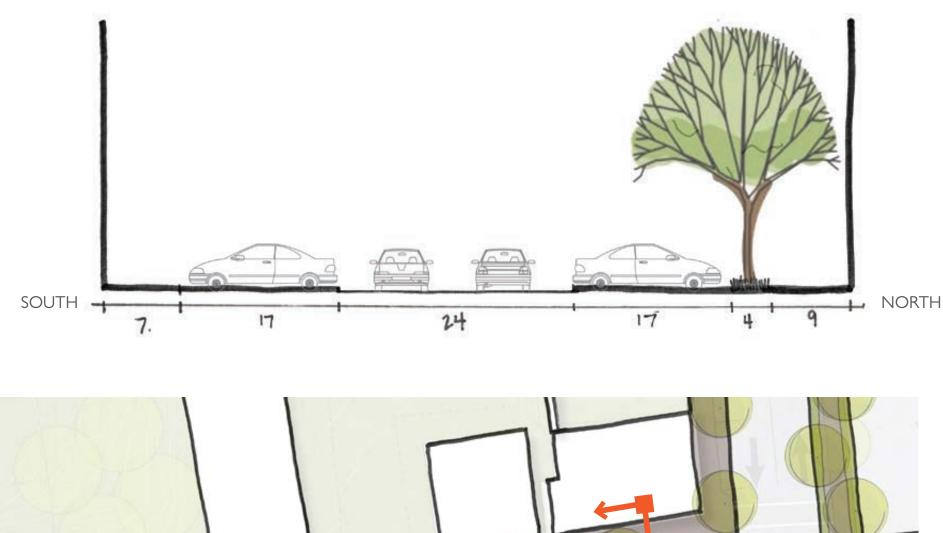
### Parking

### Vehicular Travel Lanes • 24 feet wide

### ELM STREET CONCEPT 2

• 14 perpendicular (south) • 10 perpendicular (north)

**Street Trees** • Single Row (south) • Single Row (north)



# Ν $\square$

### **Pedestrian Space** • Focus on north side of intersection • Opportunity for focal point • 7-foot sidewalk (south)

- 9-foot sidewalk (north)

- Parking • 13 angle (south) • 14 angle (north)

- **Street Trees** • No Trees (south) • Single Row (north)

### Vehicular Travel Lanes • 24 feet wide

### ELM STREET CONCEPT 3
























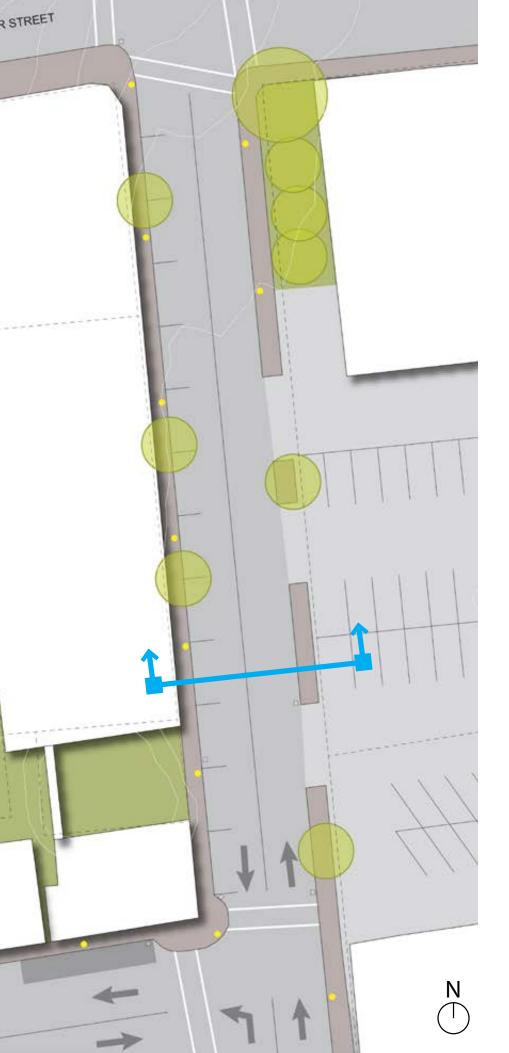
# ELM STREET





# FRONT STREET **3 PRELIMINARY CONCEPTS**



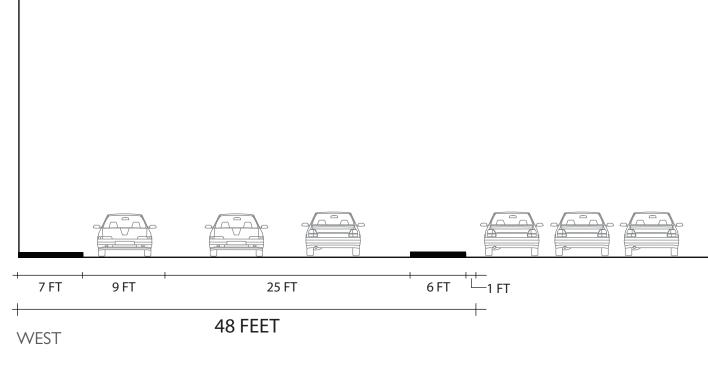


- 7-foot sidewalk (west)
- 6-foot sidewalk (east)

### Parking • 12 Parallel (west)

### Vehicular Travel Lanes • 25 feet wide • 3 curb cuts

### FRONT STREET ELEVATION



### FRONT STREET **EXISTING CONDITIONS**

Street Trees • Trees in pedestrian way (west) • Vacant tree locations (west & east)





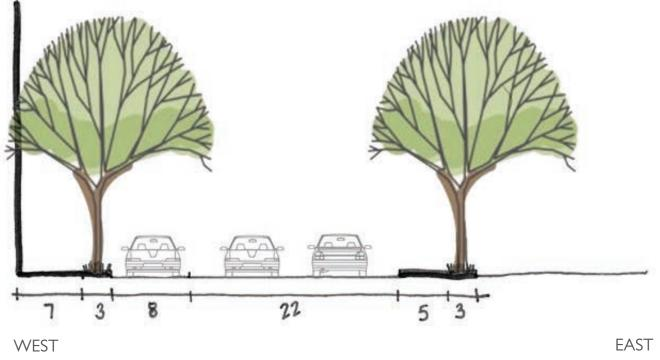
- 7-foot sidewalk (west)
- 5-foot sidewalk (east)

### Parking • 11 Parallel (west)

### Street Trees

### Vehicular Travel Lanes • 22 feet wide • 3 curb cuts

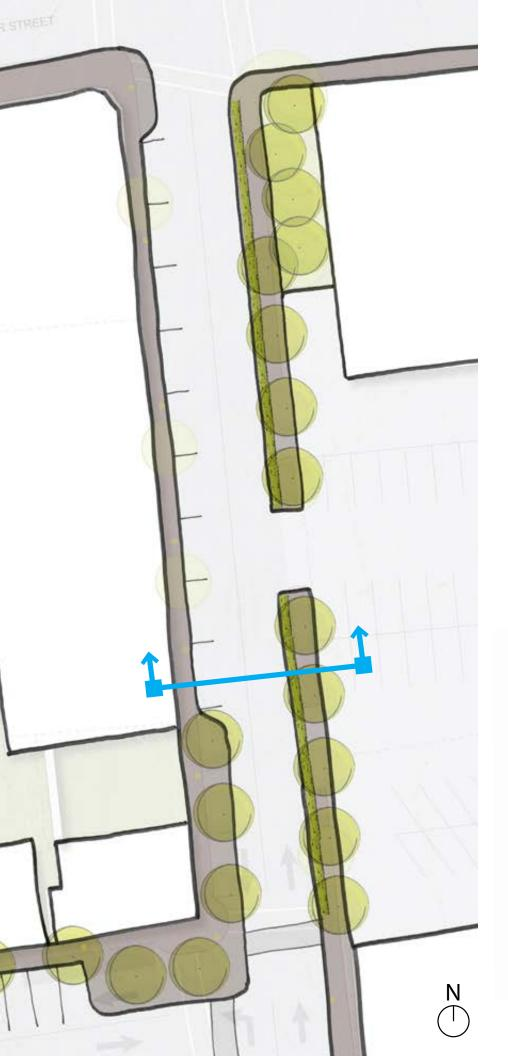
### FRONT STREET ELEVATION



### FRONT STREET CONCEPT I

• Single row of trees (west) • Single row of trees (east)





- 7-foot sidewalk (west)
- 5-foot sidewalk (east)

### Parking

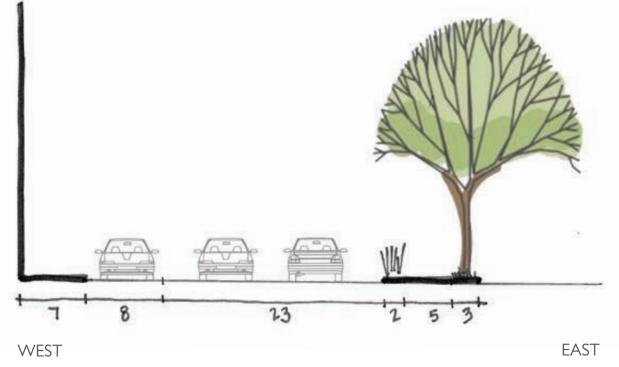
• 9 Parallel (west)

### Street Trees

- No trees (west)

### Vehicular Travel Lanes • 23 feet wide • I curb cut

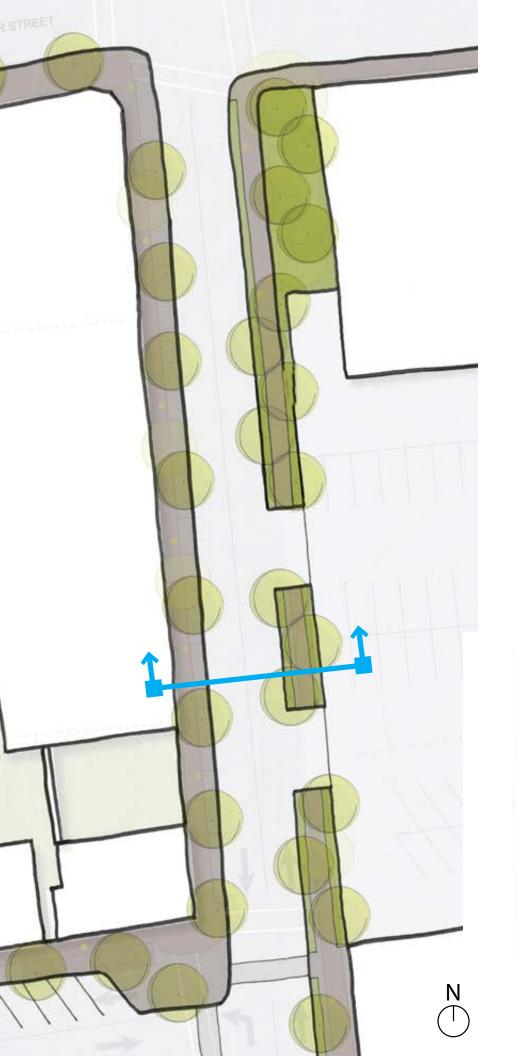
### FRONT STREET ELEVATION



### FRONT STREET CONCEPT 2

• Single row of trees & planting strip (east)





- 7-foot sidewalk (west)
- 5-foot sidewalk (east)

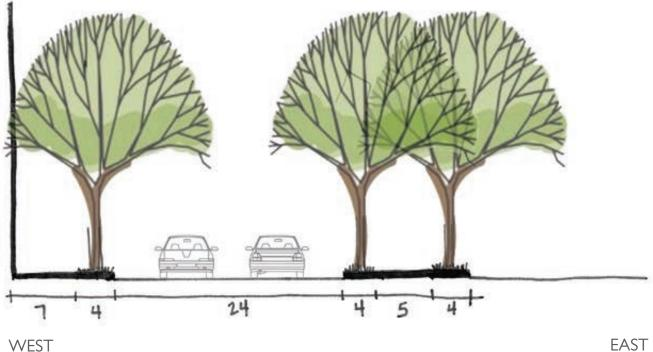
### Parking

• none

### Street Trees

### Vehicular Travel Lanes • 24 feet wide • 2 curb cuts

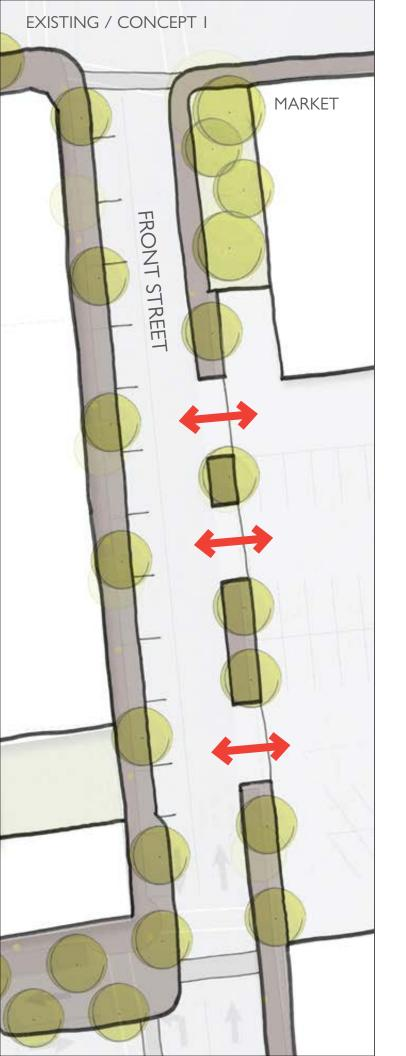
### FRONT STREET ELEVATION

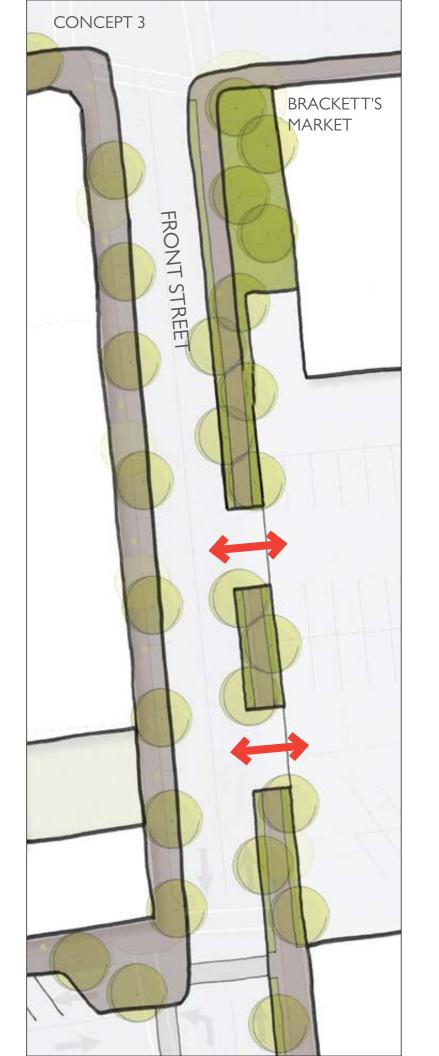


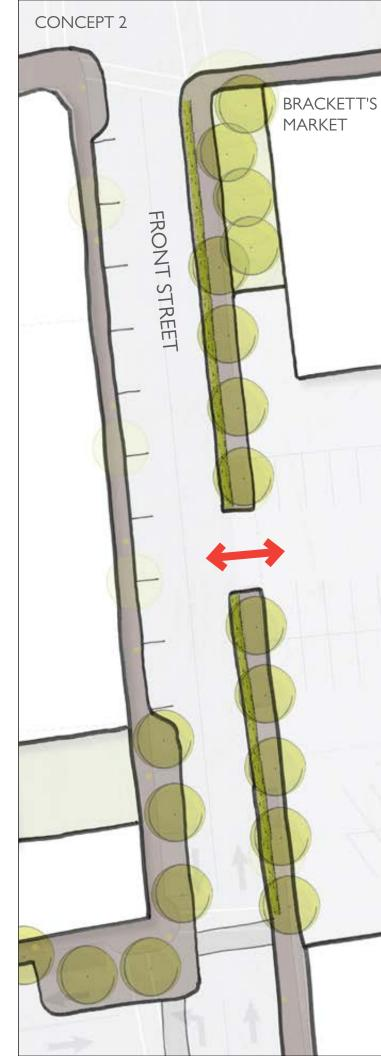
### FRONT STREET CONCEPT 3

• Single row of trees (west) • Double row of trees (east)









### FRONT STREET CURB CUTS

N





# FRONT STREET



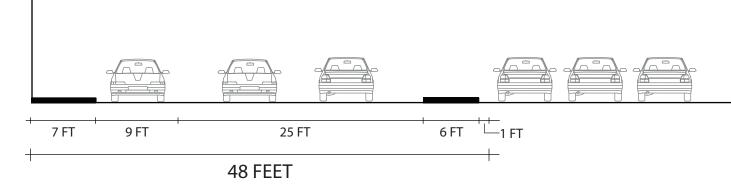
# NEXT STEPS

- Revise and refine the layout
- Further the design: materials + details
- Digital presentation for public feedback
- Final concept to be completed by end of October

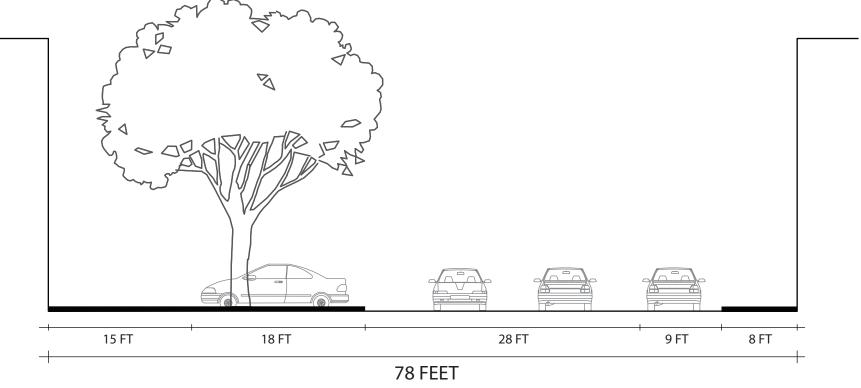


# THANKYOU!





FRONT STREET ELEVATION



ELM STREET ELEVATION

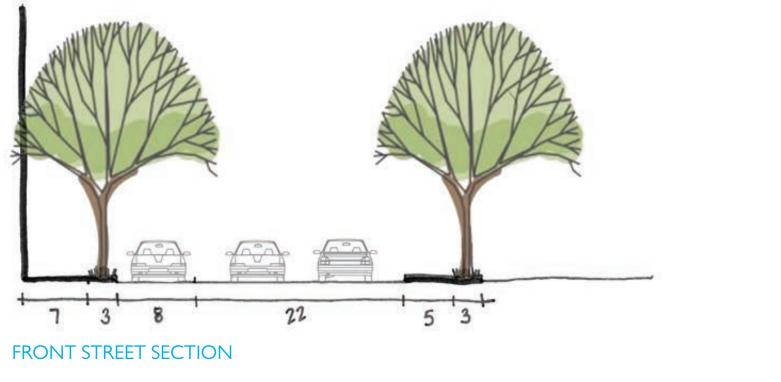
### EXISTING CONDITIONS

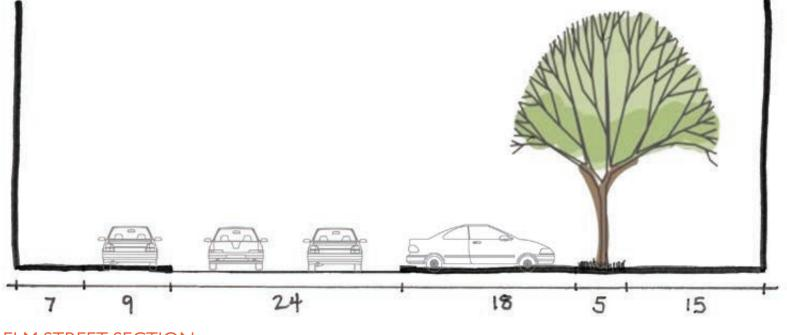


### PARKING SPACES: 27

NORTH STREET PARKING west: parallel

### ELM STREET PARKING south: parallel north: perpendicular





ELM STREET SECTION

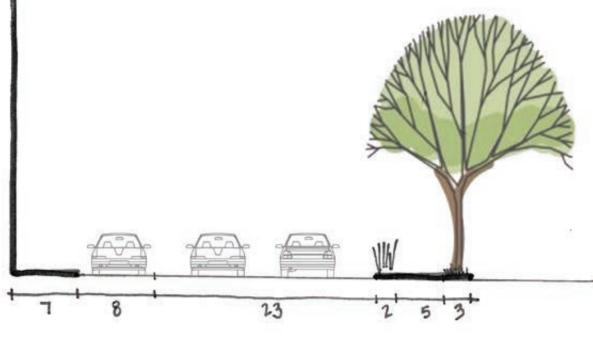
### CONCEPT I



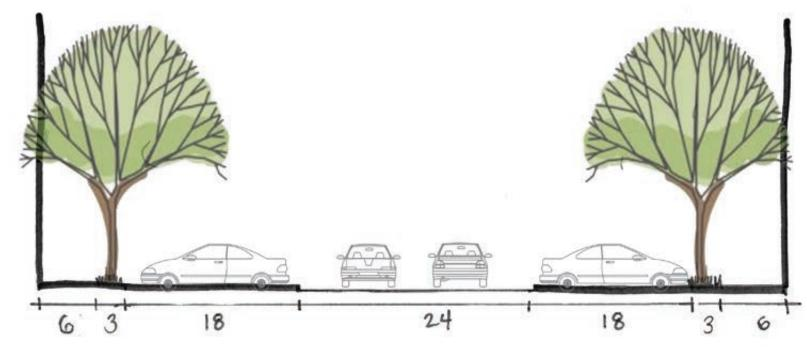
### PARKING SPACES: 33

FRONT STREET PARKING west: parallel

### ELM STREET PARKING south: perpendicular north: perpendicular



FRONT STREET SECTION

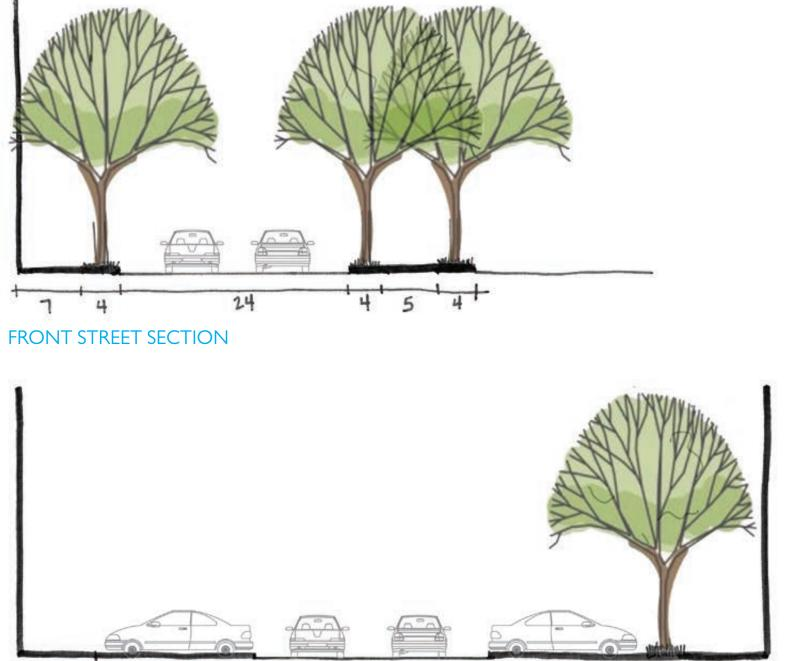



ELM STREET SECTION

### CONCEPT 2









ELM STREET SECTION

### **CONCEPT 3**



9

4

17